## THE LOCATION

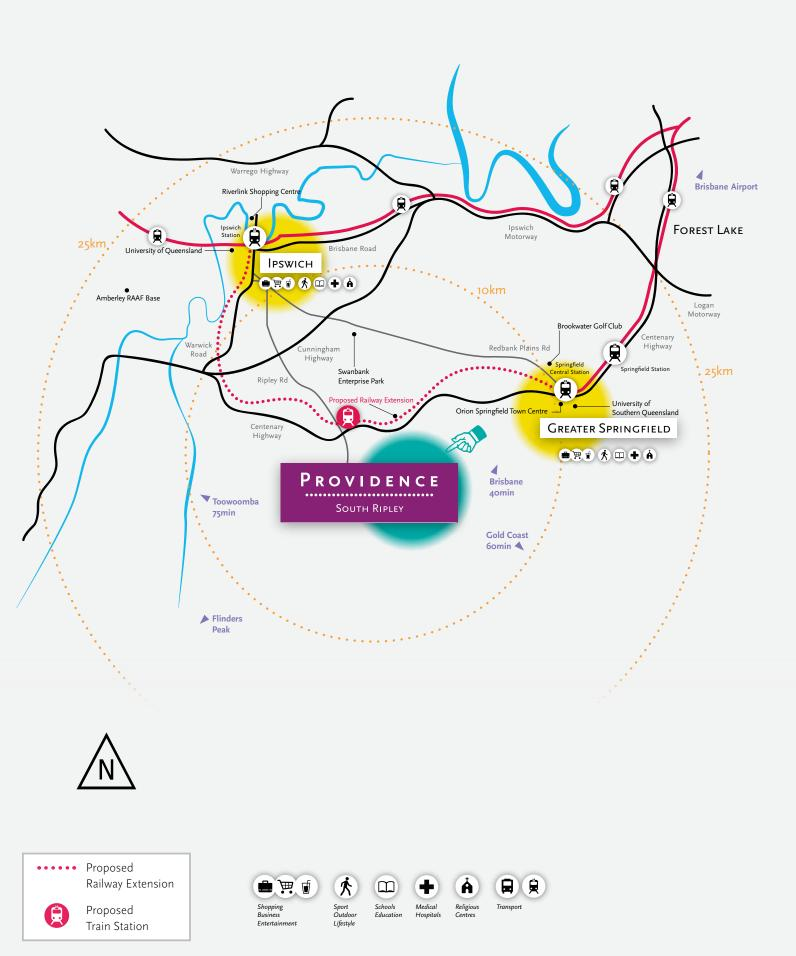
### Providence will be the biggest project in what is forecasted to be the fastest growing area in SEQ over the next 20 years.

Providence is not just a subdivision or extension of urban sprawl. It is a whole new town, that will be home to a population of some 20,000 residents, together with thriving businesses and infrastructure services.

The project is situated between Springfield and Ipswich, in the most picturesque of locations wrapped in the arms of nature with a mountain backdrop. It will be a place of great desire, drawing from the local catchment and wider Western region, domestic and international immigration. Infrastructure and housing development will reinforce the unique qualities that make Providence accessible, healthy and affordable.

Amex Corporation is committed to creating a place that captures hearts and minds and stands apart as somewhere special generating significant momentum throughout its entire development life.





#### So close to established amenities

#### **Greater Springfield**

#### Schools + Education

Augusta State

Primary School St. Augustine's College

Springfield Anglican Primary College Springfield Anglican

Secondary College Woodcrest State College Hymba Yumba

Community Hub Springfield Lakes State Primary School

St. Peters Lutheran College Springfield Central State Primary School

Springfield Central State High School New Catholic Primary School

#### Education City Precinct

- » University of South Queensland Springfield Campus
- » Bremer TAFE » MEGT
- » Union Institute of Language
- » Australian City College » Independent School (P-12)
- » 110 Bed Residential Facility
- » Central Tavern

#### Shopping + Business

+ Entertainment

Ripley Town Centre Orion Shopping Centre

Medical + Hospitals Priority Health

Medical Centre Mater Private Hospital

**Religious Centres** Springfield Christian Family

Springfield Central

#### Train Station **Childcare Centres**

Early Learning Centre

Augustine Heights St Augustine's

Child Care Centre A.B.C. Developmental Learning Centre Brookwater

> Springfield Children's Development Centre Woodcrest Early Learning

Kindy Patch Springfield

Centre & Preschool The Lakes Community Early Learning Centre

#### **Ipswich**

#### Schools + Education Bethany Lutheran Primary Blair State School

Brassall State School Bremer State High School Bundamba Primary Claremont Special School

Ipswich Campus Ipswich Central Primary School

Ipswich Grammar School Ipswich State High School Leichhardt Primary RAAF Security and

Fire School Raceview Primary Sacred Heart Pre-Schoo

> Silkstone Primary St Edmunds College St Joseph's School

St Mary's College The Bremer Institute

The University of Queensland

#### Shopping + Business + Entertainment

Booval Fair Ipswich Little Theatre Riverlink Shopping Centre Unilink Village

Sport +

Outdoor Lifestyle

Bundamba Swim Centre

Active Driving Range

Bill Paterson Oval

Haig Street Quarry

Ipswich Driving Range

Bush Reserve

Hockey Field

Ipswich Gardens

Ipswich Golf Club

Ipswich Grammar

Ipswich Race Course

Sandy Gallop Golf Club

Tivoli Sporting Complex

Medical + Hospitals

Animal Welfare League

Swifts Sports Club

Ipswich Netball Association

Ipswich United Services Club

Jim Finimore Sports Ground

Sports Field

#### Sport + Outdoor Lifestyle

**Forest Lake** 

Gailes Golf Club Queensland Lions

Soccer Club The Blue Fin Fishing Club

#### Medical + Hospitals Baywater Medical

**Religious Centres** Lake Community

Church Mission

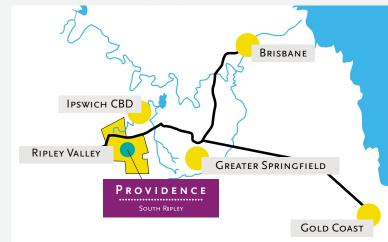
### Vision Christian Family Other **RAAF** Base Amberley

# Yamanto Shopping Centre

#### St Andrew's Hospital **Religious Centres**


Ipswich Hospital

#### Ipswich Train Station



## FACT FILE

Providence is a fully planned community, a place where people and opportunities will thrive. Over the course of the Project a wide range of facilities, services and infrastructure will be delivered for the community to enjoy.



Amex Corporation Pty Ltd and Daleswan Pty Ltd, their related bodies corporate and associated entities, their directors and officers, employees and agents (Amex) give no warranty that the information contained in this document is, or will remain accurate, complete and current. Images are given as a visual aid, and are indicative only. Plans are subject to final design and council approval, and are not necessarily to scale. To the extent permitted by law, Amex excludes all liability for any loss which arises as a result of any reliance on the information contained in this presentation or otherwise in connection with it.

#### Size

- 670 hectares total
- 200 hectares of green space
- Approximately 7,000 dwellings and home to some 20,000 people

#### Natural attributes

- A beautiful valley within a protected vast green belt, with views to the Grampian Hills and Mt Flinders Forest Park
- Bundamba Creek conservation corridor
- An integrated stormwater filter system that brings ribbons of green parkland corridors into the residential neighbourhoods is planned

#### Neighbourhood design

- Distinct precincts with their own character
- Careful neighbourhood design to ensure all homes have convenient pedestrian access to parks and community facilities
- Parks at the centre of each neighbourhood
- Leafy streetscapes
- Mix of block sizes to create an integrated community
- Safe cycleway networks throughout the community are planned
- NBN connected

#### Display Village

- Second Display Village launched officially 1st September 2018
- 29 homes from 14 of QLD's leading builders

## Community Facilities Delivered

- Providence Centre with integrated community facilities and sales centre
- Forty West Café
- Splash & Play including BBQ and picnic facilities
- Amphitheatre for community concerts
- Monthly Ripley Markets
- Annual Heart and Soul Festival
- Active Community Development and activations through Community Development Manager

### Health and wellbeing hub

Located adjacent to the town centre, the 2.8ha Providence health and community hub is planned to be a key feature. Facilities could include:

- Medical Clinic and consultation rooms
- Youth Centre
- Proposed Community Library
- Police Station
- Proposed Local Council Community Centre
- Education areas
- Therapy and rehabilitation areas
- Purpose built pregnancy and early years facility
- Day spa related services
- Community food and herb garden

#### Education

- Early Learning Centres
- Two future primary schools
- Two future secondary schools
- First primary and secondary school to open January 2020

#### Future Town Centre

- Main street with alfresco dining
- Large retail and commercial opportunities
- Major discount department store
- Major supermarkets and specialty stores
- Central public plaza
- Civic town park
- 3 4 storey apartment buildings with ground floor retail
- Provisions for Wi-Fi connection

## Future sports and recreational facilities

- Cricket ground
- AFL Football oval
- Rugby field
- Soccer pitchTennis courts
- Netball and Basketball courts
- Multi-sports Clubrooms
- Shaded Playgrounds
- Outdoor gymnasium
- Exercise equipment fitness trail
- Cycle-ways and pedestrian paths linking vibrant social places
- Picnic / BBQ facilities throughout the community
- Dog park







## THE MASTERPLAN

# Thoughtfully planned around your wellbeing

We're creating one of the world's most beautiful townships. A place wrapped in the arms of nature, where you'll be spoilt with the finest facilities, leafy village streetscapes and a friendly neighbourly way of life. This plan shows a detail view of the first neighbourhoods of Providence. The features listed apply to the entire town of Providence.

#### Size

- ► Total of 670 hectares
- ► Approximately 7,000 homes, with a population of up to 20,000 residents

#### Splash'n'Play

- ► Waterplay fun for children of all ages
- ► Adventure playground
- ► Amphitheatre for community concerts
- ► Shaded BBQ areas
- ► Picnic grounds
- ► Climbing wall

#### Parks & Reserves

▶ 200 hectares of green space

Discovery Trail

► Artscape sculptures

► Fascinating stories of the history

► Providence will be linked with an extensive

walking and cycling trail that threads through

► Nature pathways from the creek to the lookout

the entire community, as a journey of discovery

- ► Parkland recreation grounds with shaded BBQ and picnic facilities
- Discovery walking and cycle trails

#### Education

- ► Early Learning Centre
- ▶ 2 future Primary Schools
- ▶ 2 future Secondary Schools

#### Health & Wellbeing Hub

- ► Community Centres for local residents
- ► Medical Clinic and consultation rooms
- ► Youth Centre
- ► Proposed Community Library
- ▶ Police Station
- Local CouncilCommunity Centre
- ▶ Day Spa

#### Sport & Recreation

- ▶ Cricket ground
- ► AFL Football oval
- Rugby field
- ► Soccer pitch
- ▶ Tennis courts
- Netball and basketball courts
- ► Multi-sports clubrooms
- ► Shaded playgrounds
- ► Outdoor gymnasium
- Fyercise equipment fitness train
- Cycle-ways and pedestrian paths linking vibrant social places
- ► Picnic/BBQ facilities
- ▶ Dog par

#### Town Centre

- ► Main street with alfresco dining
- ► Large retail and commercial opportunities
- ► Major discount department store
- ► Major supermarkets and specialty stores
- ▶ Family Tavern
- ► Town Park for markets